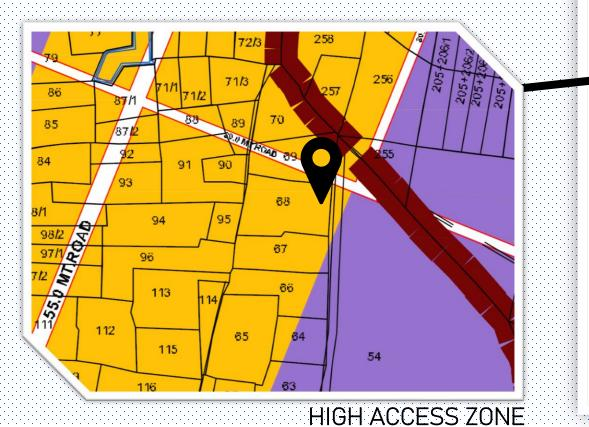
HIGH ACCESS LAND PROPOSAL

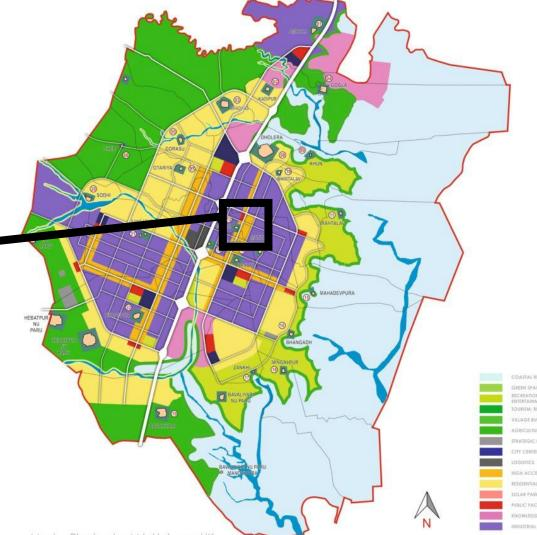
SURVEY NO 99 OLD SURVEY NO 68

VILLAGE - PANCHI

PROPERTY LOCATION AND ZONE



DHOLERA SIR FINAL PROPOSED LAND USE PLAN



Master Planing by M/s Halcrow, UK

DRAFTTP

TP SCHEME | 4B-2 KEY FEATURES

MOJE – PANCHI

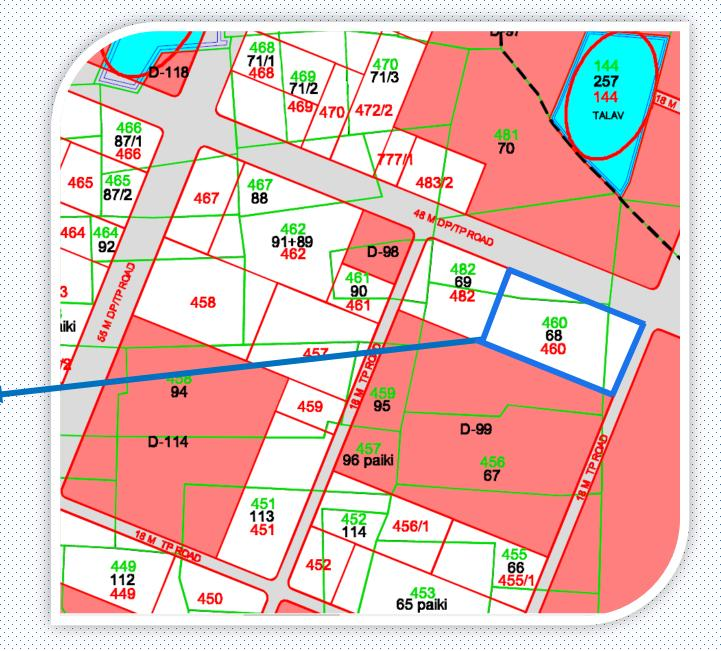
TP - 4B-2

FP NO - 460

FP AREA – 13702 SQ.YARD

ZONE – HIGH ACCESS

TYPE – N.A



SPECIAL FEATURES



THANK YOU!

